SR 475 (Selected Alignment)

From I-75 in Loudon County To I-75 in Anderson County Loudon, Knox and Anderson Counties

Section I I-40/I-75 and SR-475 Directional Interchange and Approaches

From 1.0 mile north of US 70 on I-75

To west of Everett Road Bridge on SR-475

And

From 1.2 miles west of I-75 on I-40 To the Watt Road Interchange Ramps Total Accumulated Length 4.4 miles

Loudon and Knox Counties

Section II From west of Everett Road Bridge

To east of Hardin Valley Road

(Includes one local access interchange)

Length 3.3 miles Knox County

Section III From east of Hardin Valley Road

To 0.7 miles west of SR-162 (Pellissippi Parkway)

Length 3.1 miles Knox County

Section IV From 0.7 miles west of SR-162 (Pellissippi Parkway)

To east of SR-62 (Oak Ridge Highway)

(Includes one directional and one local access interchange)

Length 2.2 miles Knox County

Section V From east of SR-62 (Oak Ridge Highway)

To 0.6 miles west of US 25W(Clinton Highway)

Length 4.6 miles

Knox and Anderson Counties

Section VI From 0.6 miles west of US 25W(Clinton Highway)

To Bullrun Valley Drive (0.8 miles west of SR-170)

(Includes one local access interchange)

Length 4.0 miles

Anderson and Knox Counties

Section VII From Bullrun Valley Drive (0.8 miles west of SR-170)

To 0.8 miles west of I-75

(Includes one local access interchange)

Length 4.3 miles

Knox and Anderson Counties

Section VIII I-75/ SR 475 Directional Interchange and Approaches

Beginning 0.8 miles west of I-75 on SR-475

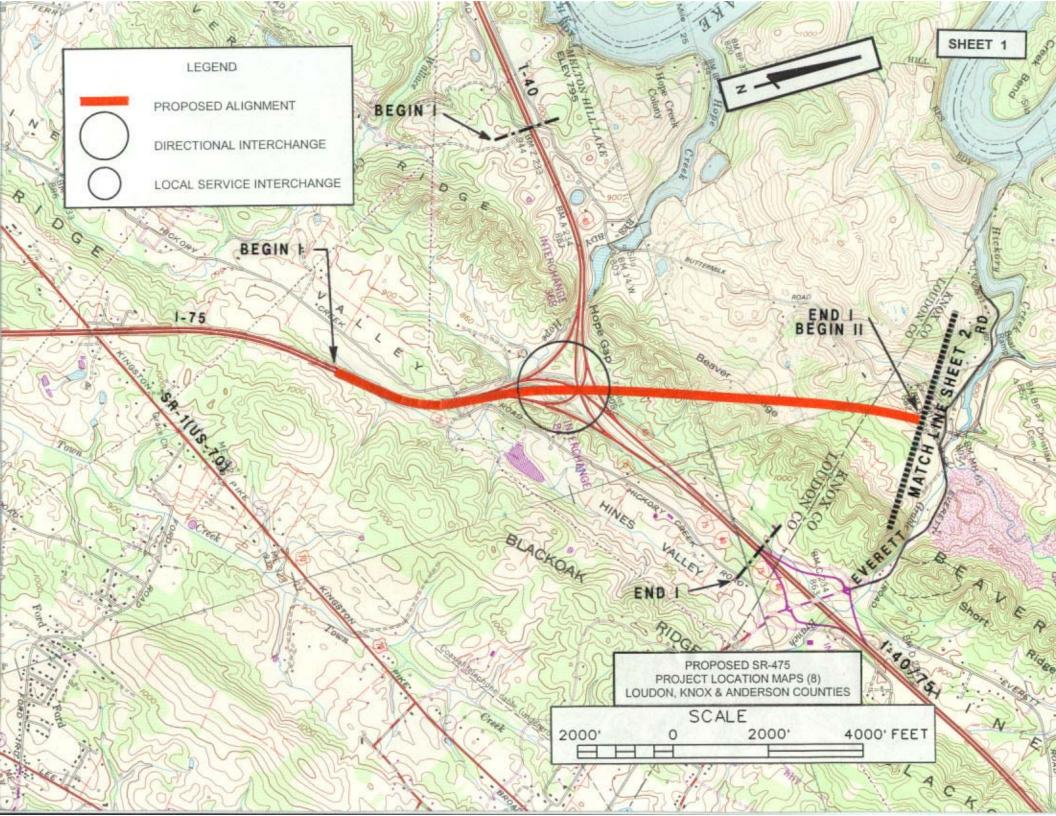
And from 0.5 miles south of Wolf Valley Road to just north of

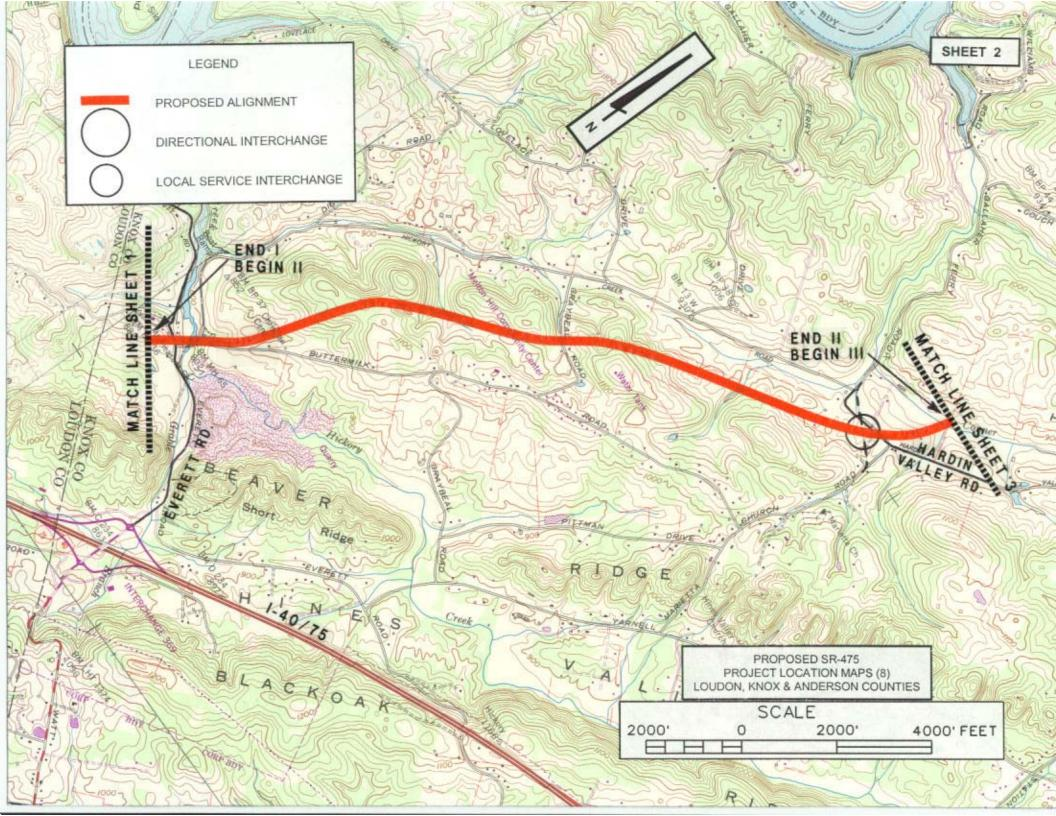
BrushyValley Road On I-75

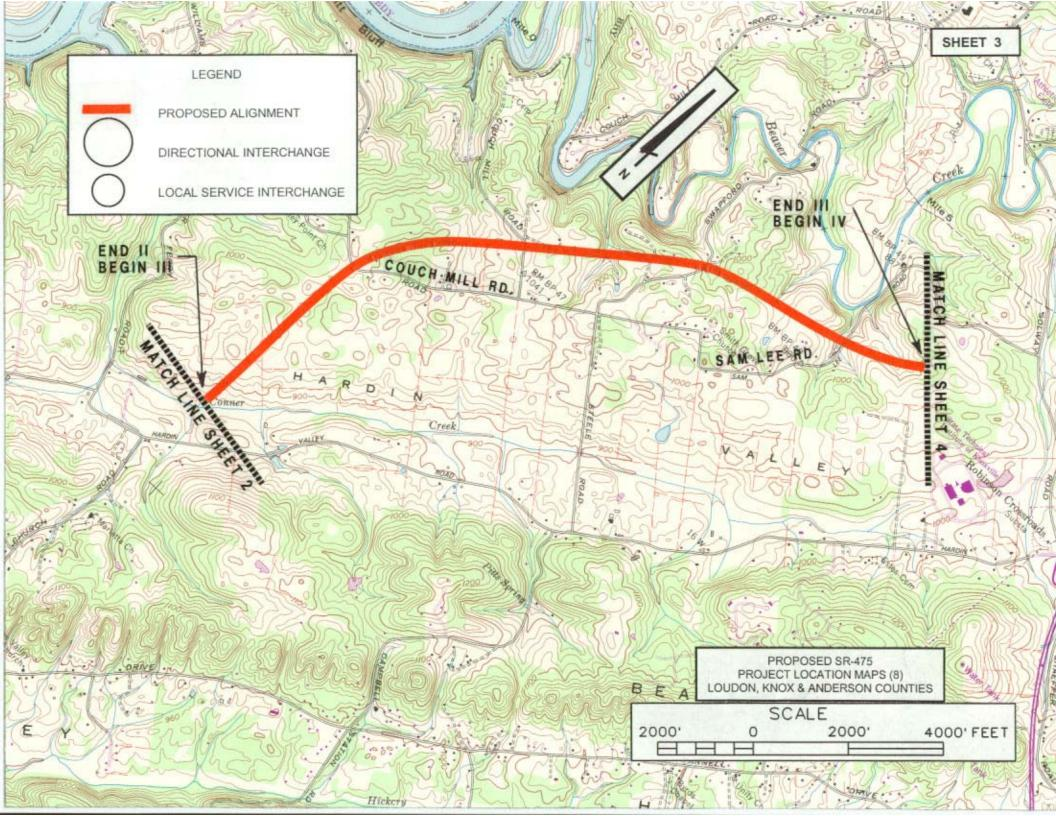
(This directional interchange should be designed for possible

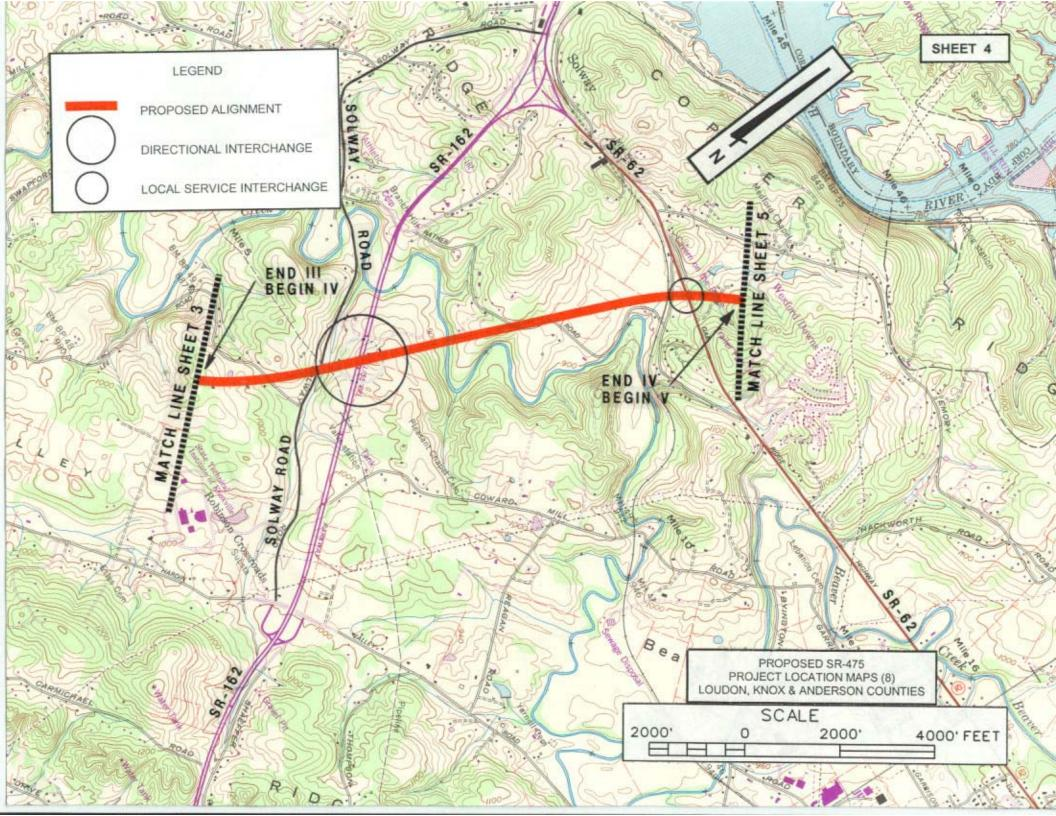
continuation to the east.)

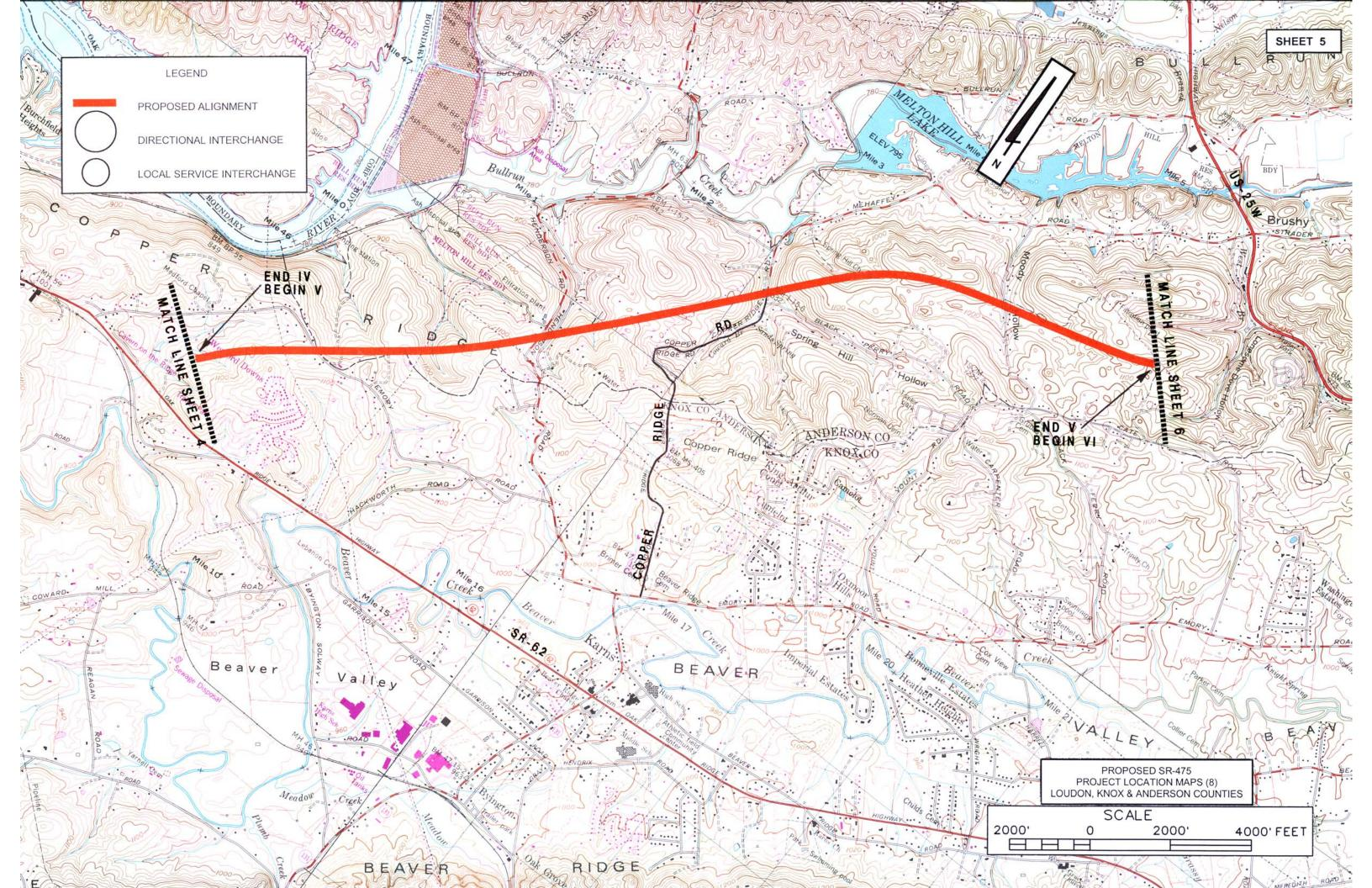
Length 2.5 miles Anderson County

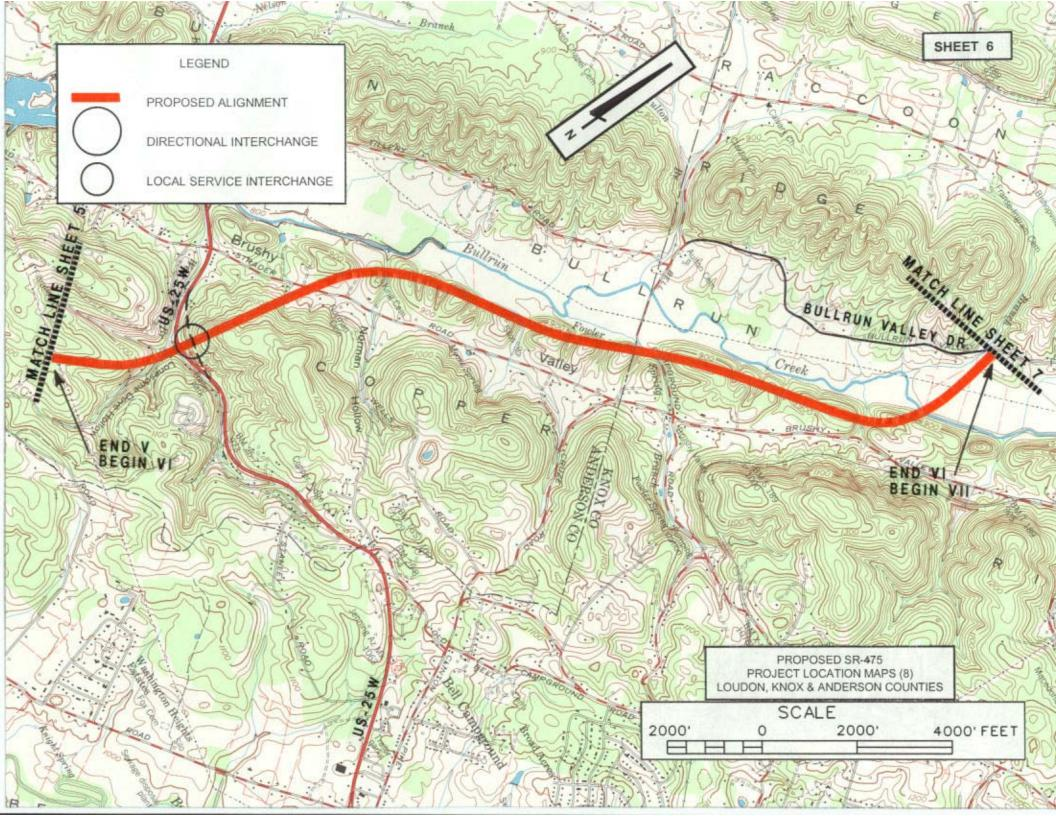


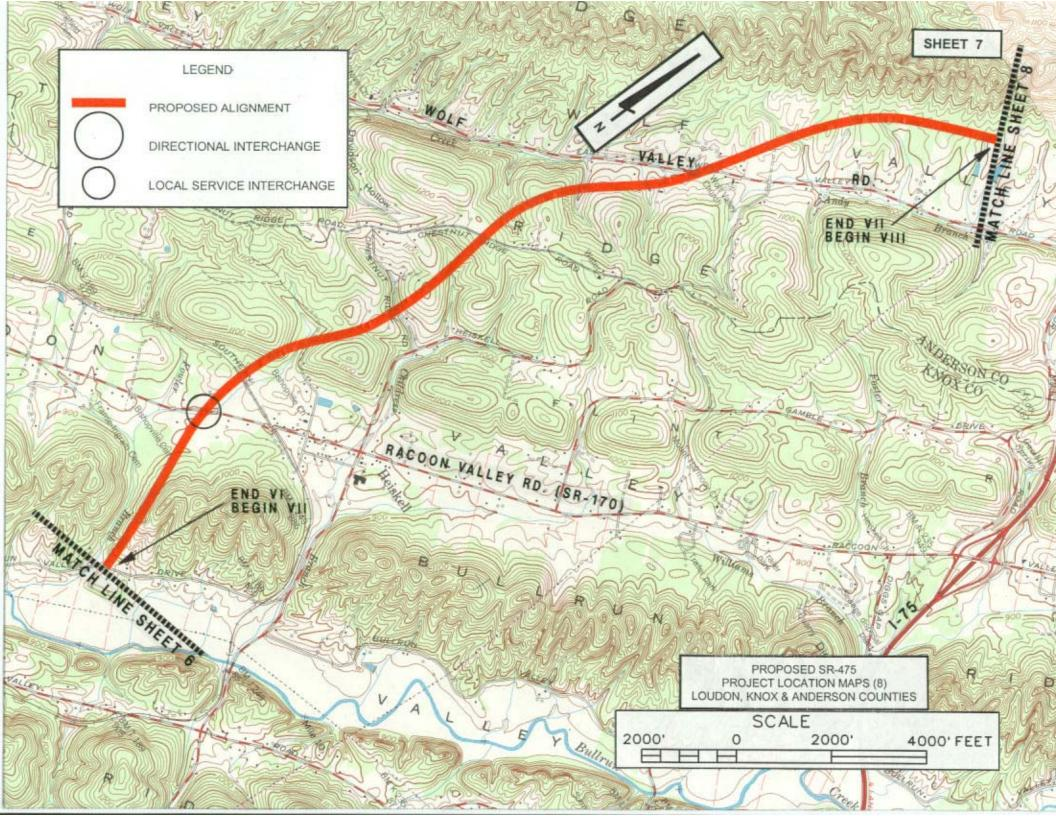


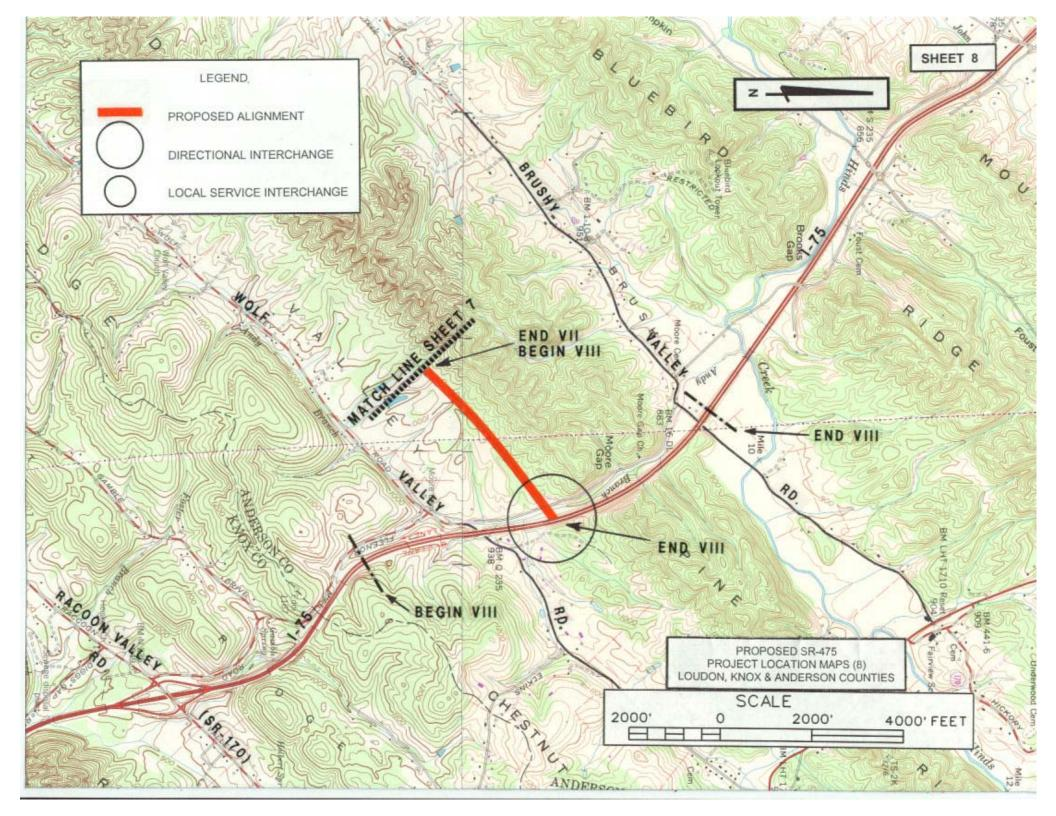












Index Of Sheets

SHEET NO. DESCRIPTION 1 TITLE SHEET
2 TYPICAL SECTION
0-1...0-34... PROPOSED LAYOUT
37 GENERAL LOCATION MAP

STATE OF TENNESSEE DEPARTMENT OF TRANSPORTATION BUREAU OF PLANNING AND DEVELOPMENT

2002 FED. AID PROJ. NO. STATE PROJ. NO.

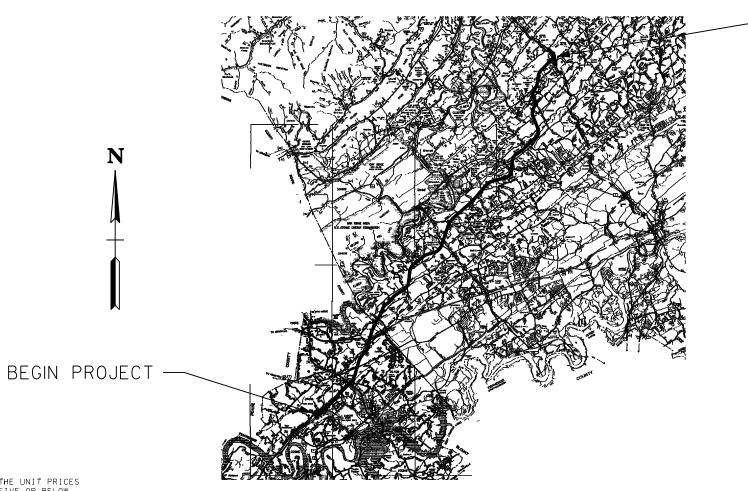
LOUDON, KNOX, ANDERSON COUNTIES

FROM: I 75 SOUTH OF KNOXVILLE TO: I75 NORTH OF KNOXVILLE

STATE HIGHWAY NO. 475 F.A.H.S. NO.



END PROJECT



SPECIAL NOTES

PROPOSALS MAY BE REJECTED BY THE COMMISSIONER IF ANY OF THE UNIT PRICES CONTAINED THEREIN ARE OBVIOUSLY UNBALANCED, EITHER EXCESSIVE OR BELOW THE REASONABLE COST ANALYSIS VALUE.

THIS PROJECT TO BE CONSTRUCTED UNDER THE STANDARD SPECIFICATIONS OF THE TENNESSEE DEPARTMENT OF TRANSPORTATION DATED MARCH 1, 1995 AND ADDITIONAL SPECIFICATIONS AND SPECIAL PROVISIONS CONTAINED IN THE PLANS AND IN THE PROPOSAL CONTRACT

CHECKED BY___

SCALE: 1"= 3 MILES

APPROVED:

DIRECTOR, DESIGN DIVISION

DATE:

COMMISSIONER

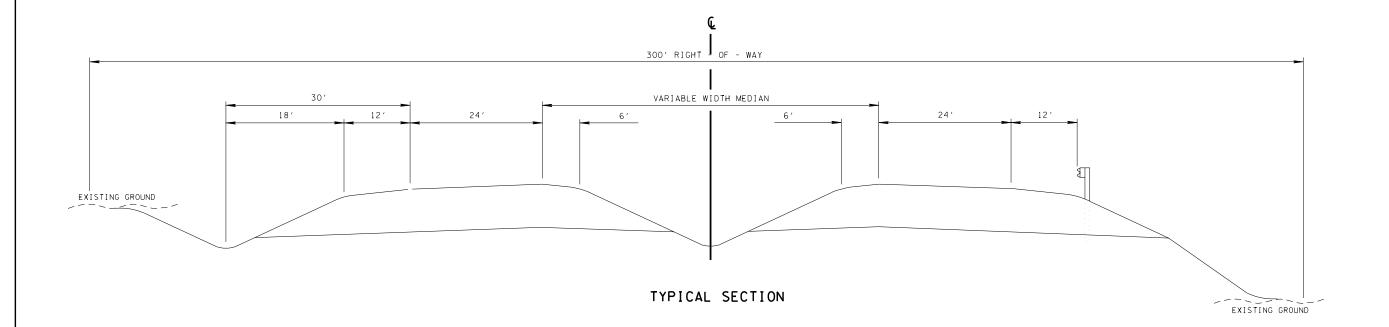
DATE

U.S. DEPARTMENT OF TRANSPORTATION FEDERAL HIGHWAY ADMINISTRATION

APPROVED:

DIVISION ADMINISTRATOR





STATE OF TENNESSEE
DEPARTMENT OF TRANSPORTATION
BUREAU OF PLANNING & DEVELOPMENT

PROPOSED ALIGNMENT STATE ROUTE 475

NOT TO SCALE







