January 22, 2018

Mr. Michael David
Tennessee Department of Environment and Conservation
Division of Solid Waste Management
Jackson Environmental Field Office
1625 Hollywood Drive
Jackson, Tennessee 38305

Dear Mr. David:

Subject: Water Use Survey Update

Former Environmental Waste Solutions (EWS) Class II Landfill

Camden, TN

Permit Number IDL# 03-0212 (Terminated)

CEC Project 171-873

Civil & Environmental Consultants, Inc. (CEC) has prepared this report documenting a Water Use Survey Update which was completed for the former EWS Landfill located in Camden, TN (site). The former EWS Camden Class II Landfill was registered with the Tennessee Division of Solid Waste Management (DSWM) with permit number IDL 03-0212. That permit was terminated in July 2017. Beginning in 2008, the site entered into the Groundwater Detection Monitoring Program, and groundwater samples were collected from site monitoring wells on a semi-annual basis. EWS entered the Assessment Monitoring Program as a result of chloride concentrations reported above the 250 mg/L EPA secondary drinking water standard at monitoring well MW-3 during the November 2015 semi-annual detection monitoring event. As a result, a Groundwater Quality Assessment Plan (GWQAP) was developed for EWS on March 14, 2016, which outlined additional groundwater quality assessment activities necessary to fulfill Assessment Monitoring Program requirements. Additional Assessment Monitoring Activities included a Water Use Survey, which was completed for the EWS Class II Landfill in accordance with the DSWM guidance document entitled "Ground Water Monitoring Guidance for Solid Waste Landfill Units (April 2006)". Before 2016, the most Recent Water Use Survey performed at the EWS Landfill was completed in October 2006, and was submitted to the DSWM in the December 2006 Hydrogeological Investigation Report for EWS. No new private or commercial sources were found beyond those identified in October 2006 in the 2016 Water Use Survey. The 2016 Water Use Survey was submitted to the DSWM on May 31, 2016, indicating no new private or commercial water sources were found beyond those identified in October 2006. Following the DSWM guidance document, a Water Use Survey Update shall be completed on an annual basis.

CEC has completed this annual Water Use Survey Update consisting of a review of the database listing of the registered water-well logs obtained from the Tennessee Department of Environment and Conservation-Division of Water Resources (DWR). On December 7, 2017, CEC obtained a current listing of the registered water well data from the DWR for the Camden (20-SE) quadrangle

Mr. Michael David CEC Project 171-873 Page 2 January 22, 2018

(Table 1) for review. According to the DWR, the coordinates for drinking water sources within a one-mile radius of the site were located on the 4th, 5th, 7th, and 8th Ninths of the Camden quadrangle. After the list of registered well logs was received from the DWR, CEC constructed a one-mile radius map of the area surrounding the landfill site based on available well coordinates and addresses. Based on the site coordinates, none of the wells listed in the 7th and 8th Ninths of the Camden quadrangle were located within the one-mile search area. After reviewing the coordinates, five (5) wells located in the 4th and 5th Ninths of the Camden quadrangle were located within the one-mile search area based on the site coordinates. One (1) of the five (5) wells located within the one-mile search area was found by plotting coordinates and was also visibly identified in the field search of the area on December 12, 2017. The identified well location was observed at 1000 Eva Road, and is identified as "Resident 1" on the tables (Table 1 and Table 2) and figures (Figure 1 and Figure 2). Four (4) of the five (5) wells located within the one mile search area, found by plotting coordinates, had different corresponding addresses or street names that were located outside of the search area (Resident 3, Resident 4, Resident 5, and Resident 6). Based on the provided information, an additional three (3) wells were located outside of the one-mile radius search area (Resident 7, Resident 8, and Resident 9). Although these additional wells were outside of the one-mile radius search area, they were included in the attached tables (Table 1 and Table 2). One (1) additional well location was visually observed at 924 Eva Road but was not identified in the current listing of registered well data from the DWR (identified as "Resident 2" on Table 2 and Figures 1 and 2)..

The information provided on the database of registered water wells encompassing the area was very limited and many of the site addresses and coordinates were not accurate or complete. Therefore, it was difficult to correlate the registered wells and potential wells visually observed in the field effort. In order to more accurately assess additional wells in the area, CEC conducted a visual (drive-by) search of properties located within the specified search radius on December 12, 2017 in conjunction with the previously scheduled 3rd Quarter 2017 Groundwater Assessment Monitoring Event. The visual search was conducted by driving slowly within the given area in search of visible small spring houses, and recording the site addresses, if observed. During the visual search, two small structures resembling well pump houses were observed at the following addresses:

- Resident 1: 1000 Eva Road A structure at this location was identified during the December 12, 2017 drive-by search of the one-mile radius area. This location had been identified as a suspected private well location according to the 2016 Water Use Survey but was not visually located during the previous 2016 Water Use Survey. The identified structure at this location appeared to be of older construction and does not look to be in use. A photograph of this structure is located in the attached photographic log.
- Resident 2: 924 Eva Road A small structure at this location was identified during the
 December 12, 2017 drive-by search of the one-mile radius area. The structure at this
 location was not identified as a suspected private well location according to the 2016
 Water Use Survey and was not visually located during the previous 2016 Water Use
 Survey. The year of construction and the current use of the small structure identified at

Mr. Michael David CEC Project 171-873 Page 3 January 22, 2018

this location could not be determined based on visual observations. A photograph of this structure is located in the attached photographic log.

Resident 1 and Resident 2 are situated approximately 2,500 feet to the Northeast of the former EWS Landfill. According to the recent groundwater reports, the groundwater at the landfill appears to generally flow in a southern direction towards Charlie Creek and Cane Creek. No other additional wells were observed at any of the other listed locations within the one-mile radius search, and no other additional wells or springs were observed during the drive-by search.

After reviewing the registered well data from the DWR and conducting the visible (drive-by) search, CEC examined the Real Estate Assessment Data from the State of Tennessee Comptroller of the Treasury website to gather information concerning the two locations identified during the search. According to the Real Estate Assessment Data, the property location at 1000 Eva Road currently has "public" water utilities available. The Real Estate Assessment Data indicated that the property location at 924 Eva Road currently has "private" water utilities available. However, the owner address indicated on the Real Estate Assessment Data is listed as "924 E. Lake St." Upon further examination, East Lake Street becomes Eva Road at or near this location. Therefore, the addresses "924 Eva Road" and "924 E. Lake St." are likely associated with the same location. The Real Estate Assessment Data for the properties described above are included in the attachments to this letter.

CEC also contacted the City of Camden Water Department (local water department) for information concerning the account status of addresses that were identified within or near the one-mile radius search area. The local water board confirmed that many of the listed addresses were connected to the public water supply by reviewing the account statuses as active or inactive. The 1000 Eva Road address that was identified within the one-mile radius search area (Resident 1) currently has an active account status with the local water department. The "924 Eva Road" address that was identified within the one-mile radius did not have an account with the local water department; however, the local water department confirmed that the "924 E. Lake St." did have an existing active water supply account. The City of Camden Water Department response to the account statuses of the identified wells is included as an attachment to this letter.

In conclusion, 1000 Eva Road and 924 Eva Road were the only two locations that have been identified within a one-mile radius of the former EWS Class II Landfill. These two locations are situated upgradient of the groundwater flow direction of the former landfill and have access to the local public water supply for personal use.

A list of registered wells provided by the DWR is included in Table 1 (Camden quad). A summary of suspected private wells located within a one-mile radius of the EWS Landfill, including the public water supply account status, is located in Table 2. A topographic map including well locations in relation to the one-mile radius is included in Figure 1. An aerial map including well locations in relation to the one-mile radius is included in Figure 2. Photographs of the wells located within the one-mile radius (Resident 1 and Resident 2) are included in the attached Photographic Log.

Mr. Michael David CEC Project 171-873 Page 4 January 22, 2018

If you have any questions, please feel free to contact me at (615) 333-7797.

Sincerely,

CIVIL & ENVIRONMENTAL CONSULTANTS, INC.

Philip Campbell

Assistant Project Manager

Kevin Wolfe

Vice-President

Attachments: Table 1 - Current Listing of Registered Well Data - Camden Quad (20SE, 4th, 5th,

7th, & 8th Ninths)

Table 2 - Summary of wells located within a one-mile radius Figure 1 - Topographic Map with Private Well Locations

Figure 2 - Aerial Map

TN Real Estate Assessment Data - 1000 Eva Road & 924 Eva Road

City of Camden Water Department Account Status Responses

Photographic Log

cc: Craig Almanza - TDEC

Table 1

Former EWS Class II Landfill-Camden, TN Current Listing of Registered Well Data-Camden Quad (4th,5th,7th, and 8th ninths) December 2017 CEC # 171-873

Ninth	Well #	Owner Name	Completion	Depth Yield gpm	Casing Ft	Finish	Quality	Latitude	Longitude	Accuracy	Lic#	County	Driller Tag	Address	Inspection	WBZ	Static Lvl	Casing Type	Finish From	Finish To	Inspect Tag	Use	Form Log
4	00500008	WARRICK J	10/7/1963	75 12	75		Unknown	360438	880530	S	10	BENTON				75	50	Steel				Residential	No
4	00500161	MELTON L	6/21/1965	36	36			360830	880526	S	269	BENTON				20	20					Residential	No
4	00500440	LEWIS R	8/8/1968	120 15			Unknown	360409	880721	S	35	BENTON				90	90	Plastic				Residential	No
4	00500482 00500494	HEDGE J ROBINSON R	10/12/1968 10/24/1968	60 15 60 7	5 60 7 55		Unknown Good	360230 360240	880708 880719	S S	35 63	BENTON BENTON				40 40	40	Plastic Plastic				Residential Residential	No No
4	00500494	MARKHAM J	10/24/1969	70 12			Good	360238	880715	S	63	BENTON				45		Plastic	2/29/1900	70		Residential	No
4	00500592	THOMPSON A	8/29/1969	20 4	21			360202	880729	S	269	BENTON				10	10	1 lastic	2/20/1000	70		Residential	No
4	00500619	RIALS M	5/21/1970	60 6	55		Good	360238	880710	S	63	BENTON				40		Plastic	2/24/1900	60		Residential	No
4	00501218	HARGROVE G.	4/8/1975	30 5	30		Good	360242	880641	S	269	BENTON				15						Residential	No
4	00501331	WALKER, RAY	8/8/1977	65 8	65		Good				269	BENTON					50					Residential	No
4	00501561	ELMORE T.F.	7/7/1980	23 4	1 23		Good	360315	880708	S	269	BENTON					10					Residential	No
4	00501661	HUGHES ARCHIE	3/26/1982	109 8	109	0	Good	360417	880608	S	269	BENTON		LITTLE IIM DD			92		0/44/4000	45		Residential	No
4	00501749 00501832	KELLEY, ROBERT LOWRY. BENNY	5/16/1984 8/22/1985	45 4 54 10		Open Hole Open Hole	Good Good	360230 360230	880500 880500		269 269	BENTON BENTON		LITTLE JIM RD OLD 69			15 25		2/14/1900 2/23/1900	45 54		Residential Residential	No No
4	00501832	HARRIS, BILLY	5/23/1985	56 5		Open Hole	Good	360230	880500		269	BENTON		LITTLE JIM DRIV			20		2/25/1900	56		Residential	No
4	00501948	FLOYD, TIM	10/15/1987	56 10		Орентные	Good	360230	880500		269	BENTON		641			32		2/25/1500	30		Residential	No
4	20054189	BAKER, MELISA	7/30/2005	70 5	70	Screen	Clear				35	BENTON	D0071709	NEXT 317 CARMEL HIGHES			50		4/9/1900	10		Residential	Yes
4	20112405	COOLEY, JIMMY	11/29/2011	63 8	63	Slotted	Clear				843	BENTON	D0093998	284 NATCHEZ TRACE ROAD)	40	40	Concrete				Residential	Yes
4	91004047	ALGOOD, TONY	11/7/1991	70 10			Good				269	BENTON		SPRING DRIVE			40					Residential	No
4	95005390	COLEMAN, KEVIN	11/13/1995	45 10	,		Good	360446	880527	F	269	BENTON	D0017379	LITTLE JIM DR	35116		18		2/14/1900	45	016052	Residential	No
5	00500141	KENNON J	7/20/1965	70	70			360413	880308	S	269	BENTON				50	50					Residential	No
5 5	00500143 00500144	HORN E ASHLEY M	7/19/1965 7/19/1965	61 61	61			360328 360325	880344 880446	S S	269 269	BENTON BENTON				45 45	45 45					Residential Residential	No No
5	00500144	TANGLEWOOD ASSO. INC	7/19/1965	87 5		Open Hole	Good	360230	880730	3	269	BENTON		WALTERS		45	50		3/27/1900	87		Residential	No
5	00501775	HICKS, ALICE	7/12/1984	84 10		Open Hole	Good	360230	880230		269	BENTON		PEA RIDGE			55		3/24/1900	84		Residential	No
5	00501880	FOX, JAMES	3/28/1986	195 20		Open Hole	Good	360230	880230		10	BENTON		EAST HILLS		190			7/11/1900	195		Residential	No
5	00501900	SURDI, HUGO	12/17/1986	44 10	+	- 1	Good	360230	880230		269	BENTON		CHALK HILL CHUR			25					Residential	No
5	00501916	FHA	5/28/1987	91 4	91		Good	360230	880230		269	BENTON		WALTERS			50					Residential	No
5	00501952	COLE, JIM	7/17/1987	140 20		Slotted	Good	360230	880230		10	BENTON		HUBBS		125			4/29/1900	140		Residential	No
5	00501962	BELL, EDWARD	3/14/1988	42 10	·		Good	360230	880230		269	BENTON		EVA			15					Residential	No
5	00502017	MELTON, JOSEPH	11/30/1988	80 20	80		Good	360230	880230		269	BENTON		FLATWOODS			56					Residential	No
5 5	00502047 20053634	HAMPTON, HENRY WILSON, ROY	9/27/1989 9/22/2005	56 5 102 15		Slotted	Good Clear	360230	880230		269 843	BENTON BENTON	D0072743	LITTLE JIM DRIV 550 SALES LANDING RD		40	25 40	Concrete				Residential Residential	No Yes
5	20053635	DUNLAP, PHILLIP	9/21/2005	75 8	3 75	Slotted	Clear	360502	880342	F	843	BENTON	D0072743	800 BEAVER DAM RD	38616	40	40	Concrete				Residential	Yes
5	20062261	WARD, TONY	6/6/2006	70 15		Slotted	Clear	000002	000042		843	BENTON	D0077804	1480 SALES LANDING RD	00010	35	35	Concrete				Residential	Yes
5	20121336	ZAHIR, KIM	5/4/2012	147 50	146	Open Hole	Clear				737	BENTON	D0095420	445 ARNOLD DR		147	60	Galvanized	5/25/1900	147		Residential	Yes
5	20122126	STEWART, RODER	9/30/2012	78 10	78	Slotted	Clear				843	BENTON	D0094019	887 SALES LANDING RD		50	50	Plastic	2/19/1900	78		Residential	Yes
5	90000004	KIMBEL, LEONARD	10/6/1989	115 10		Screen					35	BENTON		EVA RD				Steel	4/9/1900	115		Residential	No
5	9000007	MCGOWAN, OPEL	8/2/1989	60 7	60	Screen					35	BENTON		SALES LANDING R				Plastic	2/19/1900	60		Residential	No
5	90002948	CURTIS, KENT	8/20/1990	75 5	75	Caraara	Good				269	BENTON		LITTLE JIM DR			50	Disatio	F/4/4000	105		Residential	No
5	92000711 92000735	TEMPLER, WAYNE GUINN. JANETTE	7/25/1991 8/10/1990	135 100 10	125	Screen Screen					35 35	BENTON BENTON		EVA RD CHALK HILL				Plastic Plastic	5/4/1900 3/20/1900	135 100		Residential Residential	No No
5	93003553	HUMPHREY, ROBERT	7/21/1993	400 20		Screen					35	BENTON		BIRD SONG RD				Plastic	12/25/1900	400		Residential	No
5	97000490	CITY OF BIG SANDY	7/17/1996	160 50				361408	880448				D0019907	MUD CREEK		60	30	Steel	2/9/1900	160		Municipal	No
5	97001542	MOSS, BARRY	4/16/1997	87 10			Good						D0021963				75					Residential	No
7	00500444	CONLEY M	7/17/1968	37 4	38		Good	360221	880616	S		BENTON				29	29					Residential	No
7	00500448	FLOWERS W	7/12/1968	43 2			Good	360052	880614	S		BENTON				22	22					Residential	
7	00500484	FUN W	12/20/1968	85 12			Good	360216	880658	S		BENTON				50	45	Steel	3/15/1900	85		Residential	
7	00500485	SPNON B	12/26/1968	85 10 76 12			Good	360216	880658	S		BENTON	-			60	40	Steel	2/19/1900	70 76		Residential	
7	00500493 00500644	JONES E KEE B	10/18/1968 4/6/1970	76 12 54 8			Good	360145 360105	880717 880719	S S	63 269	BENTON BENTON	+			50 35	35	Plastic	3/6/1900	76		Residential Residential	No No
7	00501197	KING W.L.	6/25/1975	95 15			Good	360044	880507	S		BENTON				81	33					Residential	No
7	00501137	JORDAN A.	4/9/1975	62 10			Good	360200	890643	S		BENTON	1			35						Residential	
7	00501341	HUNT, CHARLES	9/20/1977	55 4	55		Good					BENTON					30					Residential	
7	00501355	SMOTHERS, VIRGIL	9/15/1977	38 4	38		Good					BENTON					25					Residential	No
7	00501543	JOHNSON R.	3/14/1980	62 5	<i>-</i>		Good	360021	880651	S		BENTON					42					Residential	
7	00501554	HIGDON V.	5/15/1980	44 6	3 44		Good	360136	880730	S		BENTON					24					Residential	
7	00501648	FLOYD D.	11/23/1981	41 4	41	Onon II-I	Good	360611	880553	S		BENTON	 	OFF HWW 70			21		2/0/4000	20		Residential	No
7	00501729 00501735	WELLS, J. W. TOWNSEND, LEON	11/8/1983 10/31/1983	39 8 44 4		Open Hole Open Hole	Good Good	360000 360000	880500 880500			BENTON BENTON	 	OFF HWY 70 SEE COMMENTS			15 25		2/8/1900 2/13/1900	39 44		Residential Residential	No No
7	00501735	MOORE, RALEY	8/29/1983	39 5		Open Hole	Good	360000	880500			BENTON	1	OLD 69			15		2/8/1900	39		Residential	
7	00501737	GOODRUM, LILLIE	3/13/1984	130 8	39 130		Good	360000	880500			BENTON		NATCHEZ TRACE		55	100	Plastic	5/9/1900	130		Residential	
7	00501746	HARWELL, JOHN	5/4/1984	54		Slotted	2304	360107	880655	S		BENTON	1	AIRPORT RD	31306				2/13/1900	54		Residential	
		_, -, · · ·			• • • • • • • • • • • • • • • • • • • •								1		•	l l					I		

Table 1 Former EWS Class II Landfill-Camden, TN Current Listing of Registered Well Data-Camden Quad (4th,5th,7th, and 8th ninths) December 2017 CEC # 171-873

Ninth	Well #	Owner Name	Completion	Depth Yield gpm	Casing Ft	Finish	Quality	Latitude	Longitude	Accuracy	Lic#	County	Driller Tag	Address	Inspection	WBZ	Static Lvl	Casing Type	Finish From	Finish To	Inspect Tag	Use	Form Log
7	00501763	MEDLIN, RAYMOND	6/19/1984	70	8 60	Slotted	Good	360030	880756	S	35	BENTON		AIRPORT ROAD	31306			Plastic	2/29/1900	70		Residentia	ıl No
7	00501794	JORDAN, JERRY	9/18/1984	50	6 50	Slotted	Good	360000	880500		269	BENTON		OLD 69 & NEW BY			28		2/19/1900	50		Residentia	ll No
7	00501838	MCGRADY, BOB	7/29/1985	63	8 63	Open Hole	Good	360000	880500		269	BENTON		SPRING DRIVE			30		3/3/1900	63		Residentia	ıl No
7	00501871	SMITH, TONY	5/19/1986	63 1	5 63	Open Hole	Good	360000	880500		269	BENTON		WEBB			44		3/3/1900	63		Residentia	ıl No
7	00501882	S&W PALLET MILL	5/22/1986	90	1 80	Slotted	Fair	360000	880500		35	BENTON		NATCHEZ TRACE				Plastic	3/20/1900	90		Industrial	No
7	00501930	JORDAN, JERRY	8/11/1987	39	8 39		Good	360000	880500		269	BENTON		CAMDEN BYPASS			10					Residentia	ıl No
7	00502043	JORDAN, RICKY	7/19/1989	33	5 33		Good	360000	880500		269	BENTON		PRAIRIE BR			15					Residentia	ıl No
7	00502045	ALLEN, BILLY	10/2/1989	70 1	70		Good	360000	880500		269	BENTON		HWY 70 BYPASS			32					Residentia	ıl No
7	00502049	PRICHARD, MACK	8/4/1989	70 1	5 70		Good	360000	880500		269	BENTON		641			30					Residentia	ıl No
7	00509001	ROY COLLOMP					Bad	350252	880701	S	269	BENTON										Commercia	
7	00509015	EARL LYNCH		43			Good	360004	880612	S	740	BENTON					14						No
7	20003222	ALGOOD, TONY	6/12/2000	81 1	01	Slotted	Clear				269	BENTON		SPRING CREEK DR		81	54	Concrete				Residentia	l Yes
7	20022963	TOWNSEND, JASON	8/2/2002	53	8 53		Clear	360000	880500		269	BENTON		EASTVIEW RD 725		22	22	Concrete				Residentia	l Yes
7	20051592	RODGERS, STANLEY	5/12/2005	60	6 60	Slotted	Clear				269	BENTON		MUSTANG ALLEY		30	30	Concrete				Residentia	l Yes
7	20064379	ALGOOD, MARK	10/17/2006	95 1	5 95	Slotted	Clear				843	BENTON	D0077837	750 SPRING DR.		80	80	Concrete				Residentia	l Yes
7	20080731	UNIMIN SAND CO/UNIMIN (2/15/2008	260		- · · · ·					35	BENTON	BA806	1700 SAND MILL RD			100						No
7	20111749	CRAFTON, PAUL	9/8/2011	63 1			Clear				843	BENTON		2810 AIRPORT ROAD		34	34	Concrete	1/07/1000	400		Residentia	l Yes
7	20140897	SULLIVAN, LARRY	5/5/2014	128	5 128	Screen	Clear				973	BENTON		65 COLE RD		20	20		4/27/1900	128		Residentia	l Yes
7	20142041	DOUGLASS, CHARLIE	10/14/2014	46	8 46	Slotted	Clear				843	BENTON	D0098558	1535 BIRDSONG RD		25	25	Concrete				Residentia	l Yes
7	90002946	FREELAND, WILL	8/15/1990		5 68		Good				269	BENTON		OFF OLD 69			50					Residentia	Il No
7	91001949	BEASLEY, JEFF	3/27/1991	59 2			Good				269	BENTON		OFF 641			35					Residentia	Il No
7	91001951	B.A.S.E. C.O.R.E.	4/2/1991	70 1			Good				269	BENTON		641			30					Residentia	ll No
7	91001996	MEMPHIS STONE & GRAV	4/30/1991	165 2							35	BENTON		CAMDEN OLD 70				Steel	5/19/1900	165		Commercia	a No
7	91002032	BRADFORD, CLAUDIA	7/27/1990	80 1:		Screen					35	BENTON		MCDAVID				Plastic	3/10/1900	80		Residentia	Il No
7	91002980	KEE, BILL	5/17/1991	34	8 34		Good	360000	880500		269	BENTON		AIRPORT(790)			10					Residentia	Il No
7	92000704	PERRY, DEBORAH A	10/3/1991	125	115						35	BENTON		BIRDSONG				Plastic	4/24/1900	125		Residentia	ll No
7	92002514	HARRIS, MAC	5/18/1992	42	6 10	Slotted	Good				269	BENTON		BIRDSONG CUT OF			22		1/10/1900	42		Residentia	Il No
7	93000086	SUMMERS, BILL	11/30/1992	71 1			Good				269	BENTON		SUMMER			40					Residentia	Il No
7	93001432	GOODMAN, SAM	9/28/1992	120 1:	2 100						35	BENTON		641 SOUTH				Plastic	4/9/1900	120		Residentia	ll No
7	93003500	MCDANIEL, WILLIAM M	6/5/1990			Screen					35	BENTON	B0000074	ROUTE 1 CAMDEN	0.40.40			Plastic	4/4/4000	120	0.10000	Residentia	Il No
7	94002940	FARMER, JOHNNY	8/3/1994	82 2	·		Good				269	HENRY		COUNTRY JUNCTIO	34646		30	- · · ·	1/1/1900	82	012609	Residentia	Il No
7	98001806	EARHART, TODD	2/18/1998		5 97	Screen					35	BENTON	D0029187			60	60	Plastic		97		Residentia	Il No
7	99001516	HOLLINSWORTH, JASON	4/18/1999	35	5 35		Good				269	BENTON	D0035916	DAVIS KEE			20		2/4/1900	35		Residentia	Il No
8	00501205	FREEMAN E.	6/12/1975	41	3 41		Good	360042	880432	S	214	BENTON				20						Residentia	ll No
8	00501351	CHANDLERS, DANNY	9/20/1977	50	6 50		Good				169	BENTON					30					Residentia	Il No
8	00501352	JACKSON, ERNEST	9/20/1977	53	5 53		Good	000000	22222		169	BENTON		200 4 01 171 / 77			40					Residentia	Il No
8	00501373	GRIGGS, GARY	5/19/1978	67 1:			Good	360000	880230		269	BENTON		330 ASHBY RD			50					Residentia	Il No
8	00501581	SLAFRIN W	8/29/1980	33	5 33	0	Good	360035	880415	S	269	BENTON		DIDDOONO			18		0/44/4000	00		Residentia	Il No
8	00501801	KING, J W	9/13/1983	80 20 74 10		Open Hole	Good	360000	880500		10	BENTON		BIRDSONG	04070	55	40		2/11/1900	80		Residentia	Il No
8	00501877	MEDLIN, LENARD	4/18/1986			Open Hole	Good	360142	880243	F	269	BENTON		BIVENS RD	31678		49	Di+i-	3/14/1900	74		Residentia	Il No
8	00501985	BRANCH, LYDIA	5/19/1988	74 1	·		Good	360000	880230		269	BENTON	D0040004	BIRDSONG		00	50	Plastic	2/23/1900	74		Residentia	ll No
8	20002450	GIBSON, LINN	5/6/2000	90 1	00	Screen	Clear				269	BENTON		OLD HWY 70		90	66	Plastic	3/20/1900	90		Residentia	l Yes
8	20010729	DOUGLAS, EALTON	1/25/2001	101	0 10	Open Hole	Clear				35	BENTON		50 COLEMAN RD	DD	79	43	Steel	2/18/1900	131		Residentia	l Yes
8	20054118	BRANCH, DAVID	11/12/2005		5 90	Slotted	Clear				843	BENTON		1550 CYPRESS BIVINS CK	. KD	65	65	Concrete	E/4/4000	400		Residentia	l Yes
8	20081088	BROWN, TERRENCE	3/20/2008	126 2		Open Hole	Clear	200422	000054			BENTON		BIVENS RD		125	25	Galvanized		126		Residentia	
8	20091434	THOMPSON, BILLY	5/29/2009	50 1	0 00		Clear	360133	880254		756	_		864 STONES ROAD		80	35	Plastic	3/14/1900	94		Residentia	+
8	20092139	FRENCH, RICHARD	9/18/2009	80 1			Clear	1				BENTON		605 HERRINGTON DRIVE		50	50	Concrete				Residentia	
Ö	20122578	LAUX, ROBERT WAGNER. DENIS	41223	80 72 1	5 3/20/1900	Slotted	Clear	1				BENTON		1475 BIVENS CYPRESS CH	/ KD	65	50	Concrete	2/7/1000	70		Residentia	
8	20130142		41248 33256	72 1: 72 2:		Slotted	Clear	360000	880230			BENTON BENTON	ם ווופטטם	361 STONES RD	+	70	 	Plastic	3/7/1900	72		Residentia	
8	92000708	WESTON, DENNIS ANDERSON, GROVER				Screen	Cood	360000	000230					1910 OLD HWY 70	+	202	-	Plastic	3/5/1900	72		Residentia	+
8	92001903	. ,	33732	215 25 70 10			Good	260422	000050	F		BENTON	D0047300	BUTTREY	25440	202	40		5/22/1900	215	016054	Residentia	
8	95005391	WAGNER, JIM	35019		0 3/10/1900		Good	360132	880253	•	269			STONES	35116		40		3/10/1900	70		Residentia	
8	96000147	TINNELL, HENRY	35049	52 210 1	5 2/21/1900	Clotted	Good	360115	880318	F		BENTON	D0017388		35116	110	20	Dloctic	2/21/1900	52		Residentia	_
8	96003767	BARTON, BARRY	35288	79	.,20,.000	Sioilea		 			269	BENTON		STRAWBERRY GABL	+	110	110	Plastic	7/8/1900	210		Residentia	_
8	98004859	BRANCH, LYDIA BARKER, ROBERT	36090		4 3/19/1900		Cood	1				BENTON	D0035887		+		38		1/0/1900	79 05		Residentia	
8	99001515		36268	95 10 42 10	0 4/4/1900		Good	1			269			HERRINGTON	+		35		4/4/1900	95		Residentia	
8	99002588	WAGNER, JIM no descriptions attached	36306	42 1	0 2/11/1900		Good	i	l		∠09	DENTON	D0040477	OTUNES		1	22	I	2/11/1900	42		Residentia	ıl No

^{*}Column Heading descriptions attached.

TENNESSEE DEPARTMENT ON ENVIRONMENT AND CONSERVATION

RECORDS OF WATER WELLS IN SELECTED AREAS OF TENNESSEE

EXPLANATION OF COLUMN HEADINGS

<u>CODE</u> <u>EXPLANATION</u>

QUAD/NTH Quadrangle/Ninth: Quadrangle indicates the 7.5 minute U.S.G.S. topographic map number (i.e., 305) followed by the

quadrant (NE,NW,SE,SW). Ninth represents the smaller 2.5 minute section of the map in which the well is located.

This system divides the map into (9) sections numbered from left to right, top to bottom, similar to the numbers (1-9) on a telephone key pad.

COUNTY County in which the well is located.

WELL NUM Well Number: Office identification number assigned to each well report by the Division of Water Supply.

REG NUM Registration Number: White registration tag number attached to each well by the driller.

OWNER'S NAME Name of person or organization for whom the well was drilled.

LOCATION ROAD Name of street or road from which to access well. (Blank if unknown)

COMP DATE Completion Date: Month, day and year the well was completed.

INSP DATE Inspection Date: Month, day and year the well was inspected by the Division of Water Supply. (Blank if not inspected)

TOT DEPTH Total Depth: Total depth of the well in feet.

AQ DEPTH Aquifer Depth: Depth, in feet, below land surface to the top of the shallowest aquifer or water-bearing zone tapped in well.

TOT YIELD Total Yield: Total yield of the well in gallons per minute (gpm). Yields less than one-half gpm are reported as zero.

STAT LEVEL Static Water Level: Depth, in feet, from the land surface to the level of the water standing in a non-pumping well.

CSE DEPTH Casing Depth: Depth, in feet, from the land surface to the bottom of the water-tight casing installed in the well.

CSE TYPE Casing Type: PLAST = plastic, STEEL = black or galvanized; OTHER = other material such as concrete, fiberglass, tile, etc..

WELL FINISH Well Finish: Construction of the well at the interval supplying water to the well. OPEN = open or uncased borehole, SLOT = slotted

or perforated pipe, SCREEN = manufactured screening device designed to filter out sediment and maintain the borehole wall:

while allowing ground water to enter the well through small openings.

INTERVAL Open Interval: The depth, in feet, below land surface where the open hole, screen/perforated pipe interval begins and ends.

WAT QUAL Water Quality: A description of the apparent water quality of the water from the well at the completion of construction.

INSP NUM Inspection Number: Orange inspection tag number attached to the well by the state inspector.

LATITUDE Latitude: Latitude of the well reported in degrees, minutes, and seconds.

LONGITUDE Longitude: Longitude of the well reported in degrees, minutes, and seconds.

A/C Accuracy Code: Accuracy of latitude and longitude. S = nearest second, F = nearest 15 seconds, T = nearest 30 seconds.

LOG Formation Log: Refers to the availability of a geologic formation log. Y = yes; N = No.

DRILLER Driller: The license number of the driller who supervised construction of the well. Names provided upon request.

USE Well Use: The primary purpose for which the well was constructed.

Table 2

Former EWS Class II Landfill

Summary of wells located within a one-mile radius

December 2017

CEC # 171-873

Resident Number ¹	Potential Owner at Installation ²	Suspected Address	Within one- mile radius*	In Database	Listed in 2017	Found in Field Search	Public Water Supply ³	Potential Use When Installed
Resident 1	Ashley M	1000 Eva Road	Yes	Yes	Yes	Yes	Active	Residential
Resident 2	Unknown	924 Eva Road, (aka 924 E Lake St)**	Yes	No	No	Yes	Active	Residential
Resident 2	Robert Kelley	Little Jim Road	Yes	Yes	Yes	No	No Record	Residential
Resident 3	Benny Lowry	Old Highway 69	Yes	Yes	Yes	No	No Record	Residential
Resident 4	Billy Harris	Little Jim Drive	Yes	Yes	Yes	No	No Record	Residential
Resident 5	Tim Floyd	Hwy. 641	Yes	Yes	Yes	No	No Record	Residential
Resident 6	Jimmy Cooley	284 Natchez Trace Road	No	Yes	Yes	No	Non-Active	Residential
Resident 7	E Horn	1985 Eva Road (by coordinates)	No	Yes	Yes	No	Active	Residential
Resident 8	Danny Chandlers	173 Washington Avenue	No	Yes	Yes	No	Active	Residential
Resident 9	Wayne Templer	Eva Road	No	Yes	Yes	No	No Record	Residential

Notes:

No Record - Address or name was not listed on the City of Camden-Water Accounts.

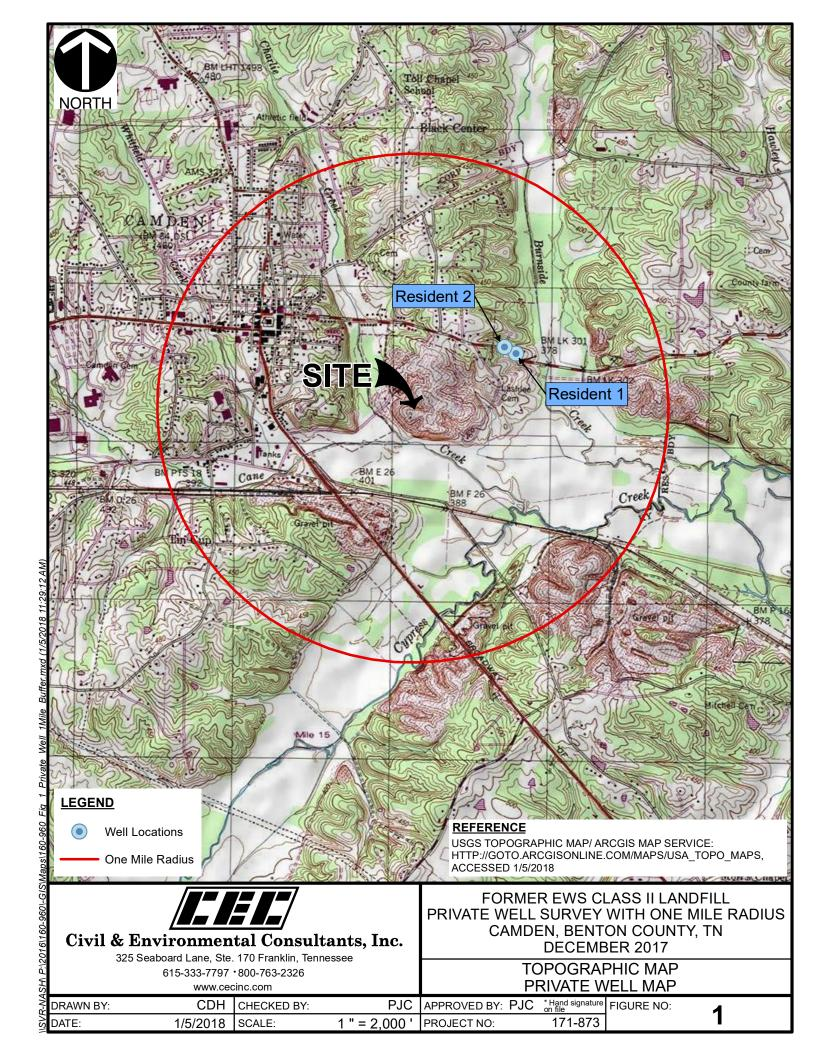
¹ Resident Numbers correspond to Figures 1 and Figure 2.

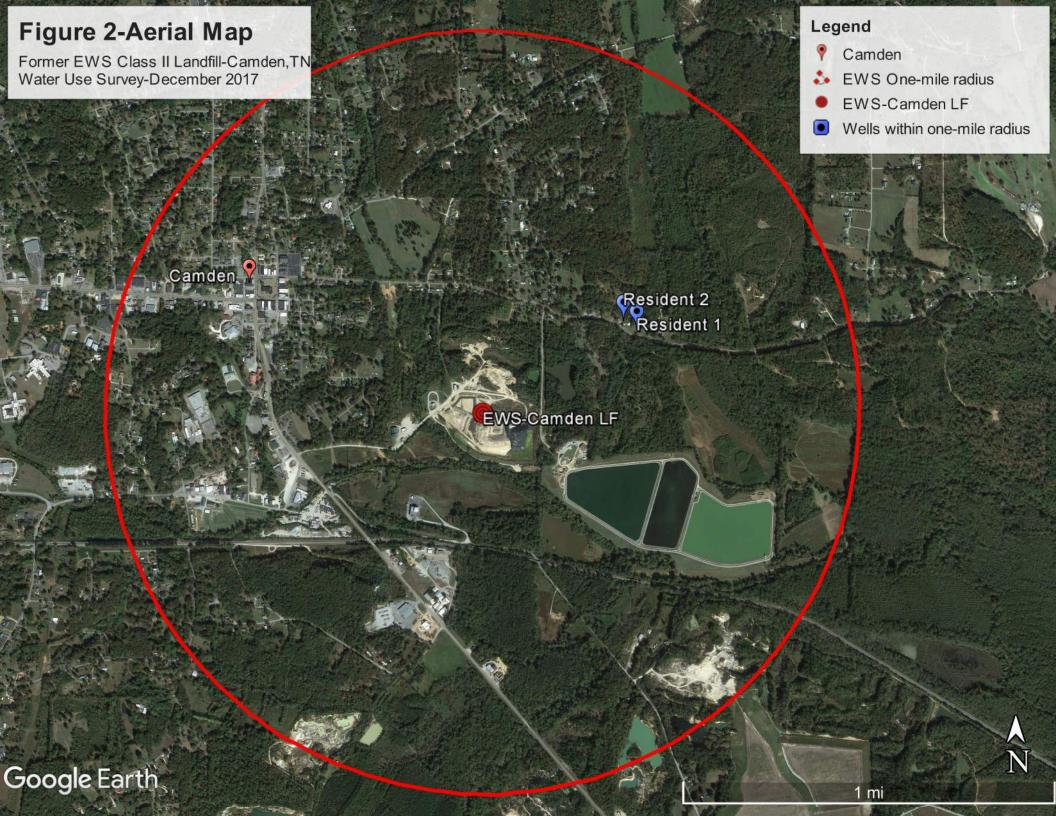
² Potential owner at installation was based on corresponding address or owner information provided on registered wells.

³ Account status for addresses according to the City of Camden Water Department.

^{*}Within one-mile radius according to the latitude and longitude coordinates on the listing of registered wells.

^{**} Addresses are associated with the same location. 924 E Lake Street has an active public water supply account.





Benton County - Parcel: 079 047.01




Date: January 3, 2018 County: Benton

Owner: ROBINSON WILLIAM E ETUX DOTTIE S

Address: EVA RD 924 Parcel Number: 079 047.01

Deeded Acreage: 0 Calculated Acreage: 1.3 Date of Imagery: 2012



TN Comptroller - OLG TDOT

State of Tennessee, Comptroller of the Treasury, Office of Local Government (OLG)
Esri, HERE, DeLorme, MapmyIndia, © OpenStreetMap contributors

Parcel Detail Page 1 of 2



Home About New Search Return to List

County Number: 003 County Name: BENTON Tax Year: 2018

Property Owner and Mailing Address

Jan 1 Owner:

DURDIN RICHARD F ETUX WINNIE MAE 1000 EVA RD

CAMDEN, TN 38320

Property Location

Address: EVA RD 1000

Map: 079 Grp: Ctrl Map: 079 Parcel: 047.02 Pl: S/I: 000

Value Information

Reappraisal Year: 2015

 Land Mkt Value:
 \$13,500

 Improvement Value:
 \$68,600

 Total Market Appraisal:
 \$82,100

 Assessment %:
 25

 Assessment:
 \$20,525

General Information

Class: 00 - RESIDENTIAL

City #: 000 City:

 SSD1:
 000
 SSD2:
 000

 District:
 05
 Mkt Area:
 A50

 # Bldgs:
 1
 # Mobile Homes:
 0

Utilities - Water / Sewer: 03 - PUBLIC / INDIVIDUAL Utilities - Electricity: 01 - PUBLIC

Utilities - Gas / Gas Type: 00 - NONE Zoning:

Subdivision Data

Subdivision:

Plat Bk: Plat Pg: Block: Lot:

Additional Description

Building Information

Building # 1

Improvement Type: 01 - SINGLE FAMILY Stories:

Living/Business Sq. Ft.: 1,232

Foundation: 02 - CONTINUOUS FOOTING **Floor System:** 04 - WOOD W/ SUB FLOOR

Exterior Wall: 11 - COMMON BRICK Structural Frame: 00 - NONE

 Roof Framing:
 02 - GABLE/HIP
 Roof Cover/Deck:
 03 - COMPOSITION SHINGLE

 Cabinet/Millwork:
 03 - AVERAGE
 Floor Finish:
 11 - CARPET COMBINATION

Interior Finish: 10 - PANEL-PLAST-DRYWALL Paint/Decor: 03 - AVERAGE

Heat and A/C: 08 - HEAT & COOLING PKG Plumbing Fixtures: 5

Parcel Detail Page 2 of 2



Subject: public water supply inquiry for private water use survey

From:

Campbell, Philip (pcampbell@cecinc.com)

To:

camdenwater@bellsouth.net;

Date:

Wednesday, December 20, 2017 7:44 PM

Kathy,

I spoke with you over a year ago to see if you may have a record of any of the following names or addresses as having an account with the city of Camden water supply. I have obtained these names and partial addresses from a list of private wells drilled in the area provided by TDEC-Division of Water Supply. The addresses were limited and the owner names were at the installation of the wells some 30 years ago. Can you please check to see if you have a record of any of these and let me know if they have a city water account? As a refresher, I am attaching the previous E-mail from last year with your response. After our review, it doesn't appear that anything much has changed, I just need to check again to make sure. You can write in the blanks for the column below labeled "public water supply" and send back to me like last time.

						But t ava	laswater, ilable
Potential Owner at Installation ¹	Potential Current Owner ²	Suspected Address	Within one-mile radius	In Database	Listed in 2006	Found in Field	Public Water Supply ³ ,
Ashley M	Resident 1	1000 Eva Road	Yes	Yes	Yes	Yes	Active
Robert Kelley	Resident 2	Little Jim Road	Yes	Yes	Yes	No	NO RECORD
Benny Lowry	Resident 3	Old Highway 69	Yes	Yes	Yes	No	NO PROOFLA
Billy Harris	Resident 4	Little Jim Drive	Yes	Yes	Yes	No	NO RACOID
Tim Floyd	Resident 5	Hwy. 641	Yes	Yes	Yes	No	NoRecord
Jimmy Cooley	Resident 6	284 Natchez Trace Road	No	Yes	Yes	No	Non ACHW
Е Ноги	Resident 7	1985 Eva Road (by coordinates)	No	Yes	Yes	No	Active
Danny Chandlers	Resident 8	173 Washington Avenue	No	Yes	Yes	No	Active
Wayne Templer	Resident 9	Eva Road	No	Yes	Yes	No	No Record

Please let me know if you have any questions or concerns. Thank you!

Philip

Philip J. Campbell, *P.G. / Assistant Project Manager

Civil & Environmental Consultants, Inc.

325 Seaboard Lane · Suite 170 · Franklin, TN 37067

Toll-Free: (800) 763-2326 · Direct: (615) 577-9354 · Fax: (615) 333-7751

Mobile: (865) 742-2526 · http://www.cecinc.com

Senior Leadership · Integrated Services · Personal Business Relationships

THE CITY OF CAMDEN

110 HWY. 641 SOUTH
P.O. BOX 779
CAMDEN, TENNESSEE 38320
Phone 731-584-4656
Fax 731-584-1781
Email cityofcamden1@bellsouth.net

Philip;

924 E. Lake St. Camden, TN 38320 Has water and it is AN Active Acct

Thanks Stephanie Bulkingham Camden Worter Dept 731-584-4456



Photo Number:

1

Description:

1000 Eva Road, Camden, TN:

Small structure resembling a pump well house . Location corresponds to "Resident 1" within the one-mile search area and can be viewed in Figure 1 and Figure 2.

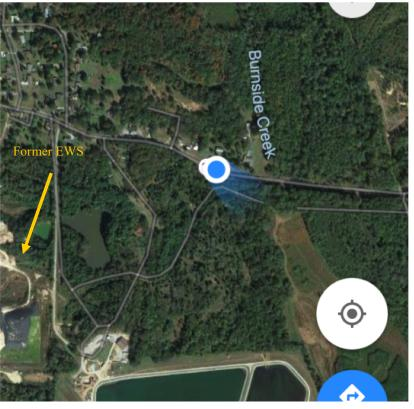


Photo Number: 2

Description:

1000 Eva Road, Camden, TN:

Google Maps screenshot of location where Photo Number 1 was taken.

©2017 Google LLC, used with permission. Google and the Google logo are registered trademarks of Google LLC

Civil & Environmental Consultants, Inc.

Franklin, TN 37067 Ph: 615-333-7797 Toll Free: 877-231-2324 www.cecinc.com

SITE NAME

Client Name: TDEC-Leidos **Project Number:** 171-873 Author: Philip Campbell

Photographs Taken on: 12/12/17



Photo Number:

3

Description:

924 Eva Road,

Camden, TN:
Small structure resembling a pump well house . Location corresponds to "Resident 2" within the one-mile search area and can be viewed in Figure 1 and Figure 2.

Photo Number:

Description:



Civil & Environmental Consultants, Inc.

Franklin, TN 37067 Ph: 615-333-7797 Toll Free: 877-231-2324 www.cecinc.com

SITE NAME

Client Name: TDEC-Leidos **Project Number:** 171-873 Author: Philip Campbell 12/12/17 Photographs Taken on: